

---

# **AreaDivider qGIS pLUGiN**

***Release 1.0.0***

**Ata**

**Jan 21, 2021**



**CONTENTS:**

<b>1</b>	<b>sources</b>	<b>1</b>
1.1	save_attributes module . . . . .	1
<b>2</b>	<b>QGIS Plugin Area Divider</b>	<b>3</b>
2.1	Plugin’s User Interface . . . . .	3
2.2	Apply The Graduated Function . . . . .	4
2.3	Type of geometry is a point or line . . . . .	5
<b>3</b>	<b>QGIS Plugin Area Divider</b>	<b>7</b>
<b>4</b>	<b>Indices and tables</b>	<b>9</b>
	<b>Python Module Index</b>	<b>11</b>
	<b>Index</b>	<b>13</b>



## SOURCES

## 1.1 save\_attributes module

**class** save\_attributes.**SaveAttributes** (*iface*)

Bases: object

**add\_action** (*icon\_path, text, callback, enabled\_flag=True, add\_to\_menu=True, add\_to\_toolbar=True, status\_tip=None, whats\_this=None, parent=None*)

### Parameters

- **icon\_path** (*str*) – Path to the icon for this action. Can be a resource path (e.g. ‘:/plugins/foo/bar.png’) or a normal file system path.
- **text** (*str*) – Text that should be shown in menu items for this action.
- **callback** (*function*) – Function to be called when the action is triggered.
- **enabled\_flag** (*bool*) – A flag indicating if the action should be enabled by default. Defaults to True.
- **add\_to\_menu** (*bool*) – Flag indicating whether the action should also be added to the menu. Defaults to True.
- **add\_to\_toolbar** (*bool*) – Flag indicating whether the action should also be added to the toolbar. Defaults to True.
- **status\_tip** (*str*) – Optional text to show in a popup when mouse pointer hovers over the action.
- **parent** (*QWidget*) – Parent widget for the new action. Defaults None.
- **whats\_this** – Optional text to show in the status bar when the mouse pointer hovers over the action.

**Returns** The action that was created. Note that the action is also added to self.actions list.

**Return type** QAction

**apply\_graduated\_symbology** (*area\_size*)

Creates Symbology for each value in range of values. Values are # of patients per zip code. Hard codes min value, max value, symbol (color), and label for each range of values. Then QgsSymbolRenderer takes field from attribute table and item from myRangeList and applies them to join\_layer. Color values are hex codes, in a graduated fashion from light pink to black depending on intensity

**createShp** (*input\_line, costs, out\_shp, sr*)

**error\_msj** (*uyari*)

**initGui()**

Create the menu entries and toolbar icons inside the QGIS GUI.

**input\_shp\_file()**

**loadLayerList()**

**load\_comboBox()**

Load the fields into combobox when layers are changed

**run()**

Run method that performs all the real work

**runAlgorithm()**

**select\_output\_file()**

**tr(message)**

Get the translation for a string using Qt translation API.

We implement this ourselves since we do not inherit QObject.

**Parameters** **message** (*str*, *QString*) – String for translation.

**Returns** Translated version of message.

**Return type** *QString*

**unload()**

Removes the plugin menu item and icon from QGIS GUI.

## QGIS PLUGIN AREA DIVIDER

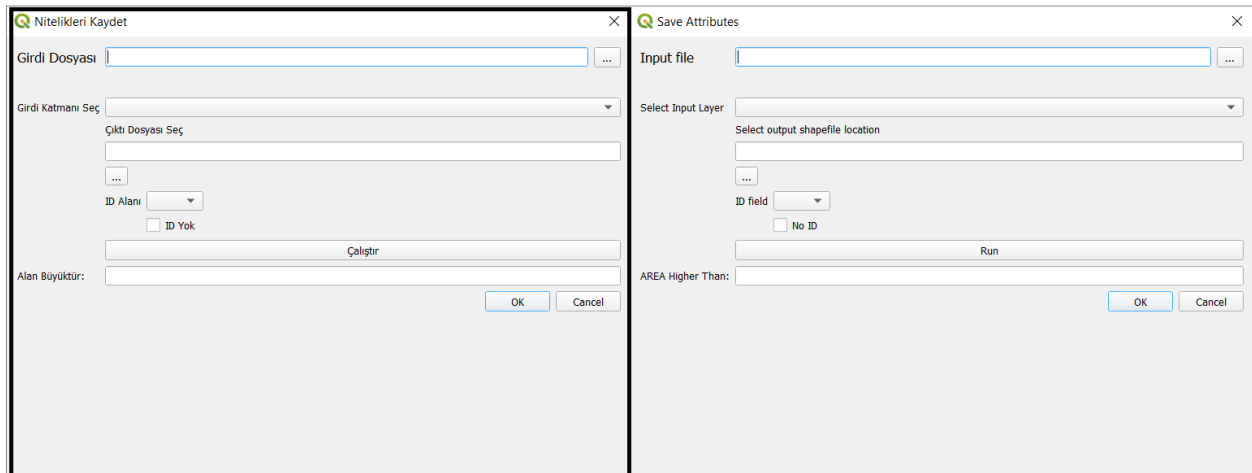
Authors:

Atahan Çelebi

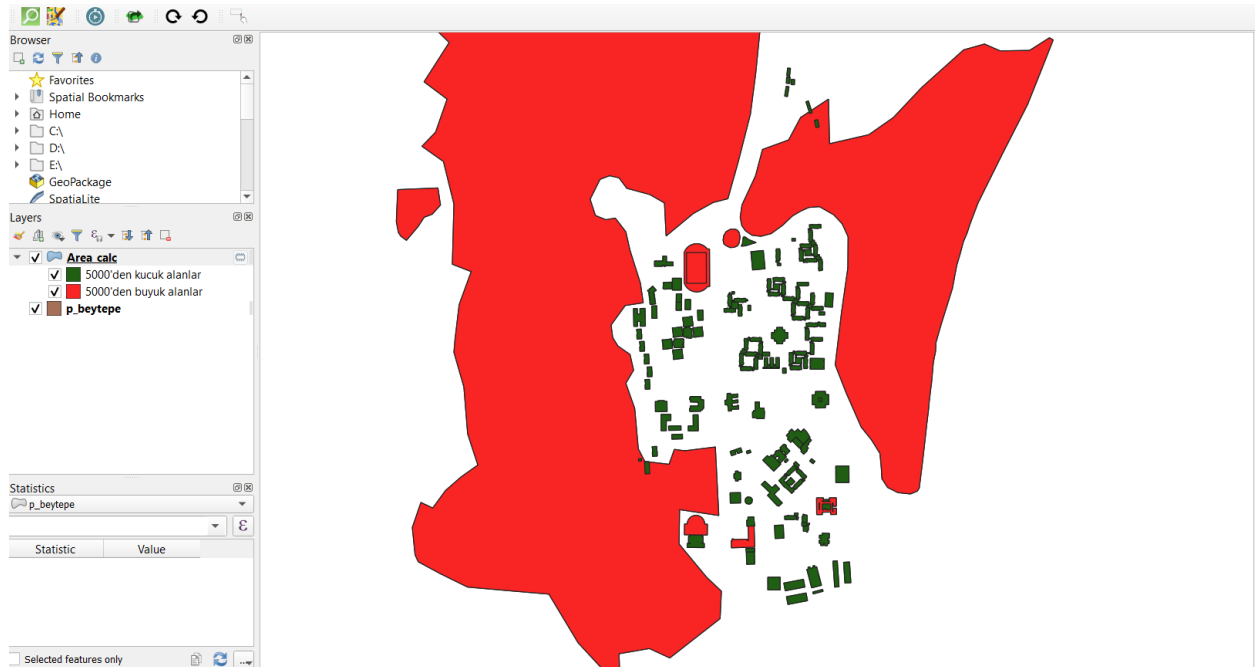
Eda Karabaş

### 2.1 Plugin's User Interface

-Language Support (Eng-Tr)



We can see the lower and upper value according to user choice. After the selection of the area unit this part split the higher areas and the lower areas



## 2.2 Apply The Graduated Function

You can also look at the Area\_calc's attribues



Area\_calc :: Features Total: 227, Filtered: 227, Selected: 0

	id	featNum	Area
1	423122190	32	1093.87
2	423122209	37	3229.29
3	423122211	38	1662.95
4	423122203	35	2965.28
5	423122206	36	1837.09
6	423211439	57	933.56
7	423211440	58	933.71
8	423211437	55	933.72
9	423211438	56	933.77
10	423211447	61	933.59
11	423211449	62	2158.29
12	423211441	59	3707.91
13	423211444	60	933.69

Show All Features

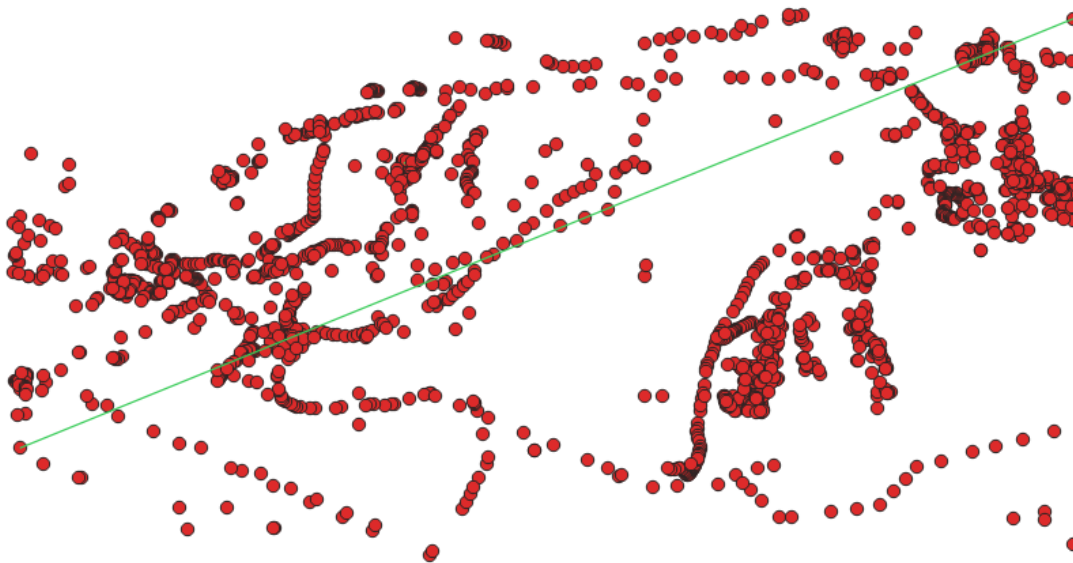
## 2.3 Type of geometry is a point or line

If we select a line shapefile it draws the minimum flight distance between the two points and the their real distance.

test\_veri :: Features Total: 1, Filtered: 1, Sel...

	id	minMesafe	gercekMes
1	1	74851.3142923...	90505.0548158...

Show All Features



Find the points that have minimum distance and the maximum distance

lines :: Features Total: 2, Filtered: 2, Select...

	startPoint_ID	endPoint_ID	segment_length
1	4193374627	4592422889	17347.5613103...
2	100006026	112649268	0.68927302465...

Show All Features

## QGIS PLUGIN AREA DIVIDER

This **unit test** work for the layer if it has been added or not and check its suitability

**Test Layer Transaction** -Qgis Project instance/Add map layer whether layer exist -try/except raise error if not exist could not pass unit test

**Test Load Layer** -Read the layer -If None could not pass unit test

Here is the all code that we implement:

```
class SaveAttributesTest(unittest.TestCase):
    """Test dialog works."""
    @classmethod
    def setUpClass(cls):
        cls.iface = get_iface()
    def setUp(self):
        """Runs before each test."""
        QgsProject.instance().clear()
        self.dialog = SaveAttributesDialog(None)
        self.attributes=SaveAttributes(get_iface())
        self.attributes.dlg=self.dialog
    def test_Layer(self):
        try:
            vlayer = QgsVectorLayer("TEST_LINE", "line", "memory")
            vlayer = QgsVectorLayer("TEST_LINE", "point", "memory")
            vlayer = QgsVectorLayer("TEST_LINE", "polygon", "memory")

        except:
            self.assertTrue(True==False)

    def test_Layer_Transaction(self):
        try:
            vlayer = QgsVectorLayer("TEST_LINE", "line", "memory")
            QgsProject.instance().addMapLayer(vlayer)

        except:
            self.assertTrue(True==False)

    def test_load_layer(self):
        path=os.path.dirname(os.path.realpath(__file__)) + "../..save_attributes/
↳unittests/"
        ds = ogr.Open(path+"c_beytepe.shp", 0)
        self.assertTrue(ds==None)

    def tearDown(self):
        """Runs after each test."""
```

(continues on next page)

(continued from previous page)

```
self.dialog = None

if __name__ == "__main__":
    suite = unittest.makeSuite(SaveAttributesDialogTest)

    logging.basicConfig(stream=sys.stderr, level=logging.DEBUG)
    runner = unittest.TextTestRunner(verbosity=2)
    runner.run(suite)
```

## INDICES AND TABLES

- `genindex`
- `modindex`
- `search`



## PYTHON MODULE INDEX

### S

`save_attributes`, [1](#)





## INDEX

### A

`add_action()` (*save\_attributes.SaveAttributes method*), 1

`apply_graduated_symboly()` (*save\_attributes.SaveAttributes method*), 1

### C

`createShp()` (*save\_attributes.SaveAttributes method*), 1

### E

`error_msj()` (*save\_attributes.SaveAttributes method*), 1

### I

`initGui()` (*save\_attributes.SaveAttributes method*), 1

`input_shp_file()` (*save\_attributes.SaveAttributes method*), 2

### L

`load_comboBox()` (*save\_attributes.SaveAttributes method*), 2

`loadLayerList()` (*save\_attributes.SaveAttributes method*), 2

### M

`module`  
    *save\_attributes*, 1

### R

`run()` (*save\_attributes.SaveAttributes method*), 2

`runAlgorithm()` (*save\_attributes.SaveAttributes method*), 2

### S

`save_attributes`  
    *module*, 1

`SaveAttributes` (*class in save\_attributes*), 1

`select_output_file()`  
    (*save\_attributes.SaveAttributes method*), 2

### T

`tr()` (*save\_attributes.SaveAttributes method*), 2

### U

`unload()` (*save\_attributes.SaveAttributes method*), 2